Update on the DBO Pilot Program in Barrow Canyon

R.S. Pickart, WHOI

Outline

- Quick look at hydrographic coverage and results
- Construction of website for PO component of DBO

USCGC Healy breaking ice in the Beaufort Sea Photo by Rachel Fletcher

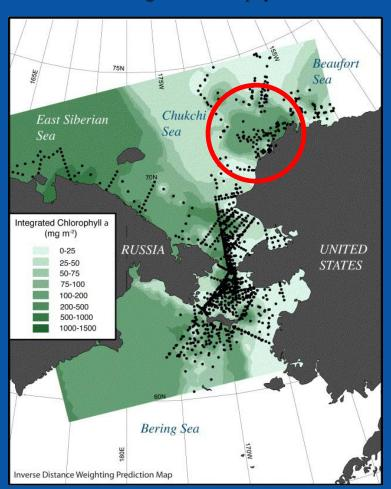
Present DBO Sites



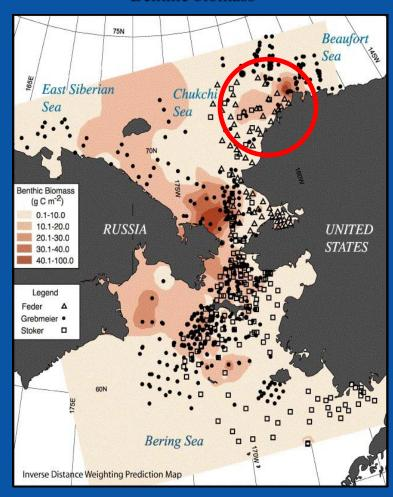
DBO Site 5: Barrow Canyon

It was decided to start a timeseries of vertical sections across Barrow Canyon, since this region is considered a biological "hotspot".

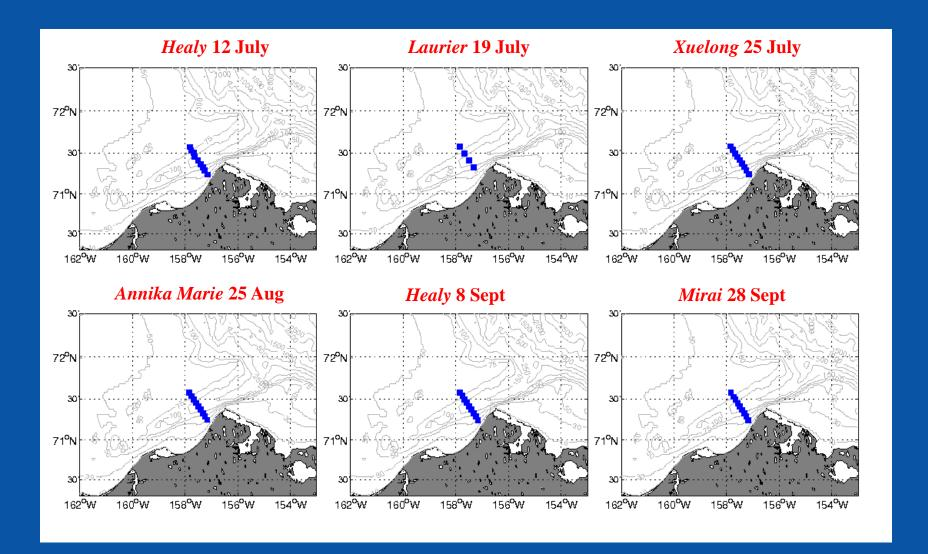
Integrated chlorophyll

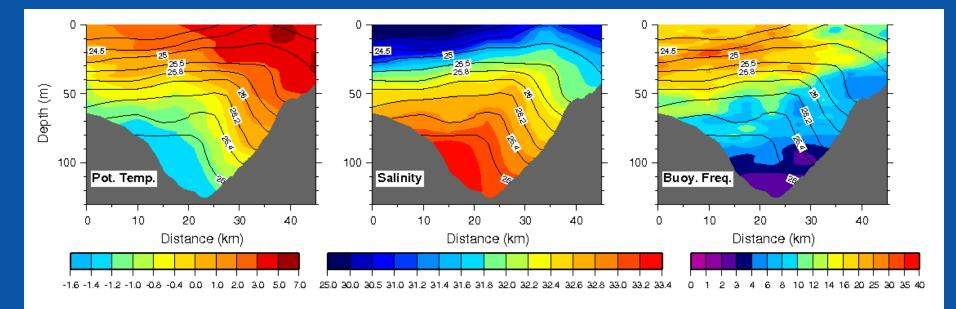


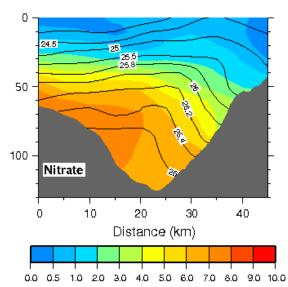
Benthic biomass



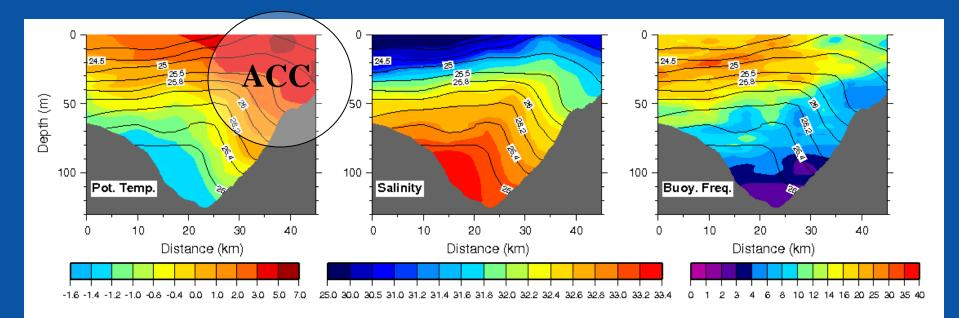
6 occupations of Barrow Canyon transect in 2010

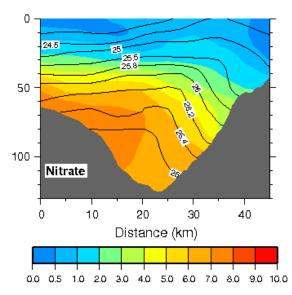






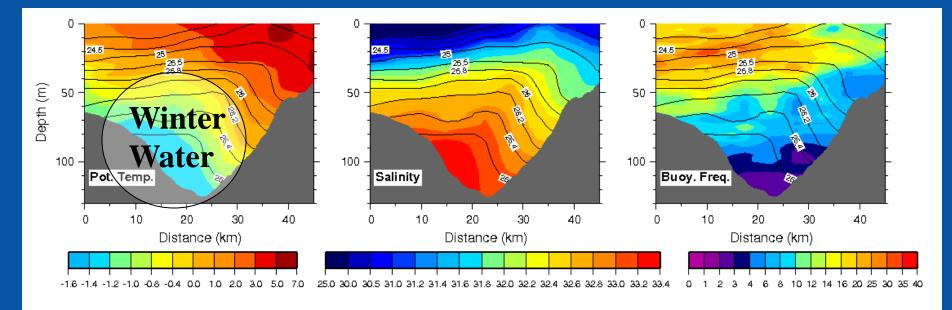
Mean Sections

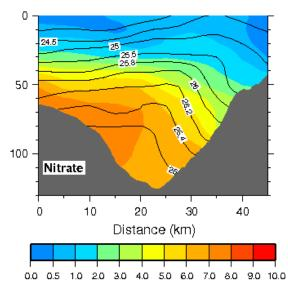




Mean Sections

ACC is warm, fresh Strong thermal wind shear Nitrate is drawn down.



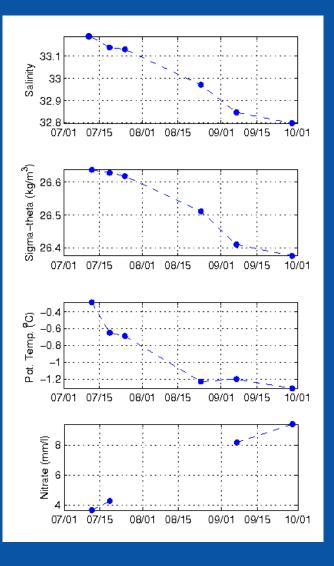


Mean Sections

Winter water is cold, weakly stratified High in nitrate
On opposite side of canyon as ACC

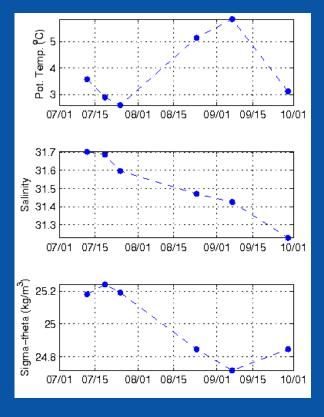
First-ever top-to-bottom timeseries across the canyon.

Winter water layer



As the season progresses, the winter water gets fresher, lighter, colder, and higher in nitrate.

Alaskan Coastal water layer



Note: Not enough spatial coverage to quantify the nitrate in the ACC

The temperature of the ACC peaks in September, but the current gets progressively fresher throughout the summer.

Immediate questions arise...for example:

Why does the winter water get *colder* as the summer progresses and become *higher* in nitrate?

Occupations of Barrow Canyon transect in 2011

In 2011 there were 5 occupations

July (Laurier)

July (Healy)

September (Annika Marie)

October (Healy)

November (Healy)

Occupations of Barrow Canyon transect in 2012

In 2012 there were 6 occupations

August (Healy)

August (Aquila)

August (Fairweather)

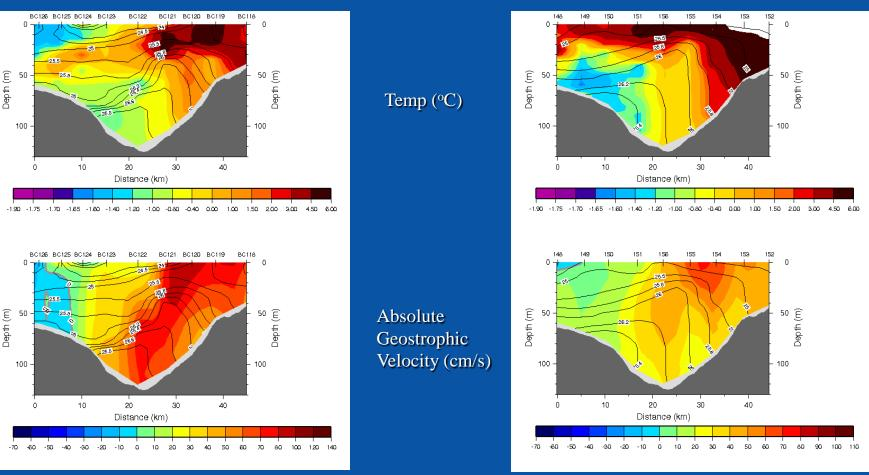
September (Annika Marie)

September (Mirai)

October (Healy)

Comparison between July 2010 and July 2011

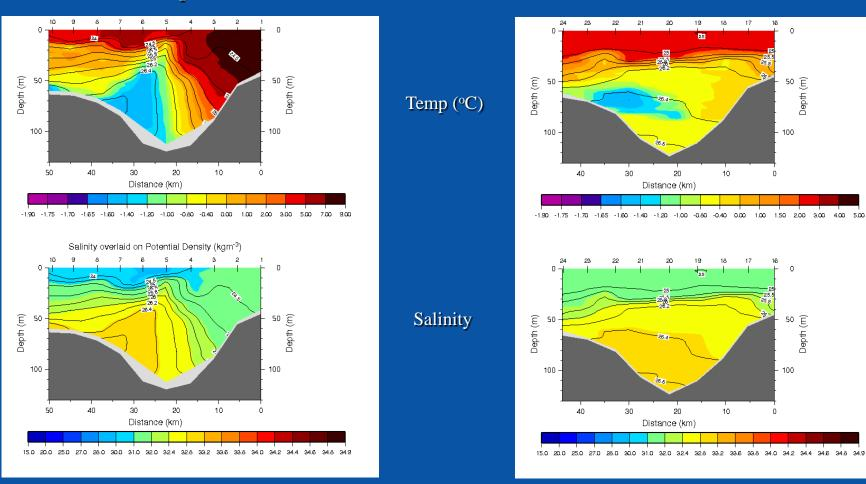




In early summer 2011 the ACC was warmer and the subsurface winter-remnant water was colder. However, the northward flow in the canyon was significantly weaker. Why ??

Comparison between Sep 2010 and Oct 2011

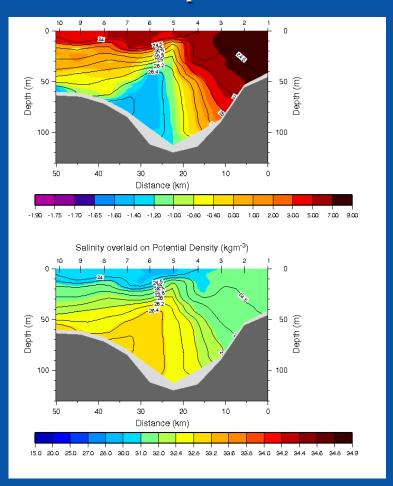
8 Sep 2010 7 Oct 2011



The ACW is absent in the 2011 crossing. Is this a seasonal difference or an inter-annual change (or both)?

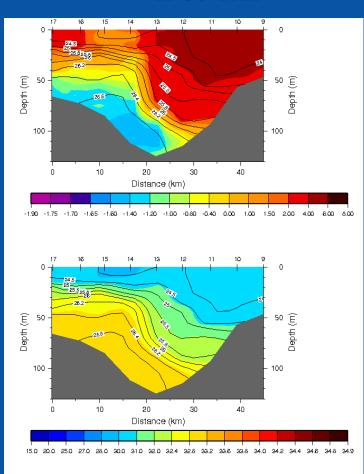
Comparison between Sep 2010 and Oct 2012

8 Sep 2010 11 Oct 2012



Temp (°C)





What have we learned so far from the DBO Pilot Study?

Positives

The concept can work! (17 occupations by 4 nations since 2010).

Immediate data sharing is advantageous.

The more occupations the better to help sort out seasonal versus interannual variability.

The information can help with the interpretation of individual studies by providing temporal context.

What have we learned from the DBO Pilot Study?

Challenges

Requires coordination and commitment (e.g. might have had two additional occupations in 2010).

Need for spatial resolution of water sample variables (e.g. nitrate).

Data quality, processing, submission.

Website for the PO component of DBO is nearly finished



DISTRIBUTED BIOLOGICAL OBSERVATORY

Linking Physics and Biology

Welcome to the DBO Cruise Database

Here you will find CTD, ADCP, and Water Sample data for all the DBO cruises since 2010.

- · Search cruises by several criteria in the Cruises section,
- Read about the <u>Data Formats</u> for each data type,
- Get in touch with us if you have any questions.

■ Home■ Cruises

■ Data Format

Contact

Cruise Database Search

- Use the filters below to narrow down cruises by 1 or more criteria
- Clicking on a cruise id will take you directly to that cruise page.
- Clicking on a column header will sort the table according to that parameter.

ow 10 💠 entries			Search:	
Transect	Cruise ID	Vessel	Chief Scientist	Cruise Date
- Barrow Canyon -	AON	Annika Marie	- Carin Ashjan -	Aug.22 - Sep.15 2012
- Barrow Canyon -	AON	Healy	- Robert Pickart -	Oct.5 - Oct.25 2012
- Barrow Canyon -	BOWFEST Annika Marie - Carin Ashjian		- Carin Ashjian -	Aug 2011
- Barrow Canyon -	CHAOZ Mystery Bay		- Catherine Berchok - Phyllis Stabeno - Jeff Napp - Sue Moore -	Aug - Sep 2011
- Barrow Canyon -	Shell - Conoco Phillips Environmental Program	Westward Wind	- Tom Weingartner - Bob Day - John Burns -	Aug - Oct 2011
- Barrow Canyon -	<u>AON</u>	Healy	- Robert Pickart -	Oct 2011
- Central Chukchi Sea -	Conoco Phillips - Shell - StatOil Environmental Program (CSESP)	Westward - Bob Day -		Sep.13 - Sep.30 2012
Central Chukchi Sea - Barrow Canyon -	HLY1201 - COMIDA Hanna Shoal USCGC Healy - Jackie Grebmeier -		Aug.5 - Aug.25 2012	
- Southern Chukchi Sea -	RUSALCA-Leg1 Khromov - Rebecca Woodgate -		Jul.13 - Jul.21 2012	
- Southern Chukchi Sea -	Korean Expedition (KOPRI)12	Araon	- Kyungho Chung -	Jul.29 - Aug.? 2012
Transect owing 1 to 10 of 22 entries	Cruise ID	Vessel	Chief Scientist	Cruise Date

Home
Cruises
Data Format
Contact

Cruise Database Search

- Use the filters below to narrow down cruises by 1 or more criteria
- Clicking on a cruise id will take you directly to that cruise page.
- Clicking on a column header will sort the table according to that parameter.

Transect \$\ \psi\$ Vessel \$\ \psi\$	Bio Parameters San ert Pickart	npled \$ Year \$	(Month ‡)	
Show 10 + entries			Search	:
Transect	Cruise ID	Vessel	Chief Scientist	Cruise Date
- Barrow Canyon -	AON	Healy	- Robert Pickart -	Oct.5 - Oct.25 2012
- Barrow Canyon -	AON	Healy	- Robert Pickart -	Oct 2011
- Southern Chukchi Sea - Barrow Canyon -	Healy 1101	Healy	- Robert Pickart - Kevin Arrigo -	Jul.15 - Jul.25 2011
- Southern Chukchi Sea - Barrow Canyon -	Healy 1001	Healy	- Robert Pickart - Kevin Arrigo	Jun 15 Jul 25 2010
- Southern Chukchi Sea - Barrow Canyon -	<u>Healy 1001</u>	Healy	- Robert Pickart - Kevin Arrigo	Jun 15 Jul 25 2010
Transect	Cruise ID	Vessel	Chief Scientist	Cruise Date
Showing 1 to 5 of 5 entries (filtered from 22 to	tal entries)			Previous Next

-	-		40.0	

Home

Cruises

Data Format

Contact

Cruise Database Search

- Use the filters below to narrow down cruises by 1 or more criteria
- Clicking on a cruise id will take you directly to that cruise page.
- Clicking on a column header will sort the table according to that parameter.

ow 10 ¢ entries			Search:	
Transect	Cruise ID	Vessel	Chief Scientist	Cruise Date
- Barrow Canyon -	<u>BOWFEST</u>	Annika Marie	- Carin Ashjian -	Aug 2011
- Barrow Canyon -	CHAOZ	Mystery Bay	- Catherine Berchok - Phyllis Stabeno - Jeff Napp - Sue Moore -	Aug - Sep 2011
- Barrow Canyon -	Shell - Conoco Phillips Environmental Program	Westward Wind	- Tom Weingartner - Bob Day - John Burns -	Aug - Oct 2011
- Barrow Canyon -	AON	Healy	- Robert Pickart -	Oct 2011
Southern Chukchi Sea - Barrow Canyon -	Healy 1101	Healy	- Robert Pickart - Kevin Arrigo -	Jul.15 - Jul.25 201
Southern Chukchi Sea - Barrow Canyon -	<u>C30</u>	Sir Wilfrid Laurier	- Jackie Grebmeier - Svein Vagle -	Jul.6 - Jul.21 201
Transect	Cruise ID	Vessel	Chief Scientist	Cruise Date

DISTRIBUTED BIOLOGICAL OBSERVATORY

Linking Physics and Biology

Home

Cruises

Data Format

Contact

transect: Barrow Canyon

cruise id : HL1101

vessel: Healy

chief scientist: Robert Pickart contact:rpickart@whoi.edu dates: Jul 15 - Jul 25 2011

CTD Data


SeaBird format (.zip)

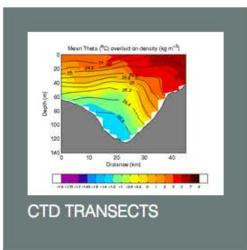
ADCP Data

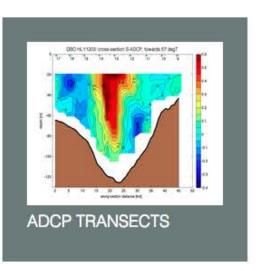
- Matlab Format (.mat)
- ASCII format (.txt)

Bottle Data

- Salinity (.SAL)
- Oxygen (.OXY)







Home
Cruises
Data Format
Contact

Data Formats

- All CTD data is provided in the standard SeaBird format (.cnv files)
- ADCP data is provided in both Matlab (.mat) and ASCII format (.txt)



SeaBird (.cnv)

- Header with the metadata
- Sensor info from the cast
- SeaBird Processing Modules applied along with parameters used





Matlab (.mat)

- vm_data
- ctd_nominal
- ctd_thissect

ASCII (.txt)

- time (in GMT)
- cross-section v
- along-section v



